

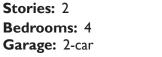
# Ocean Terrace BRONSON



Elevation N



**Elevation N** 



Approx. square feet: 2,550

Plan Number: J26B

The main floor of the thoughtful Bronson plan offers a private study, an inviting great room, a spacious dining room and a well-appointed gourmet kitchen with center island. There's also a convenient main-floor master suite with private bath and a relaxing covered patio. Upstairs, you'll find a relaxing loft, laundry room and three generous bedrooms, including a second master suite with a deluxe bath.



**Elevation P** 



Elevation Q

## COMMUNITY LOCATION

4082 Seaside Drive Jacksonville Beach, FL 32250 904-541-2555

#### **HOME GALLERY**

1560 Wells Road, Building A Orange Park, FL 32073 800-221-3014



### **COMMUNITY LOCATION**

4082 Seaside Drive Jacksonville Beach, FL 32250 904-541-2555

#### HOME GALLERY

1560 Wells Road, Building A Orange Park, FL 32073 800-221-3014



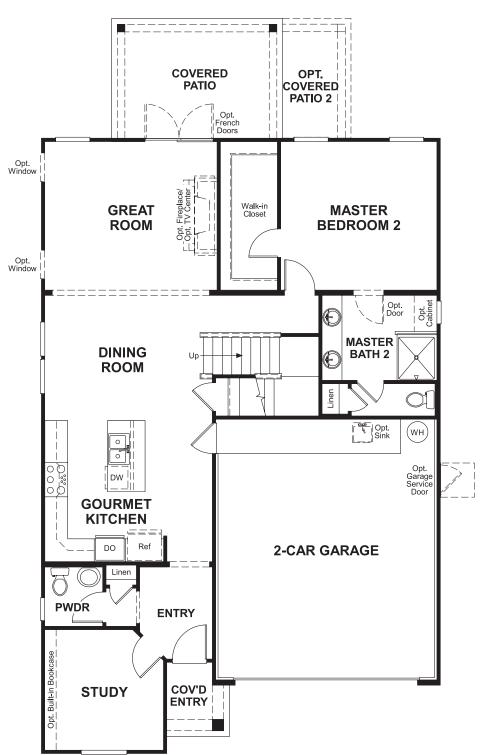
Main Floor

Ocean Terrace **BRONSON**  Approx. square feet: 2,550 Stories: 2

**Bedrooms:** 4

Garage: 2-car Plan Number: |26B

Floor Plan



THIS PLAN'S PROJECTED HERS® INDEX = 0 Projected Rating Based on Plans – Field Confirmation Required

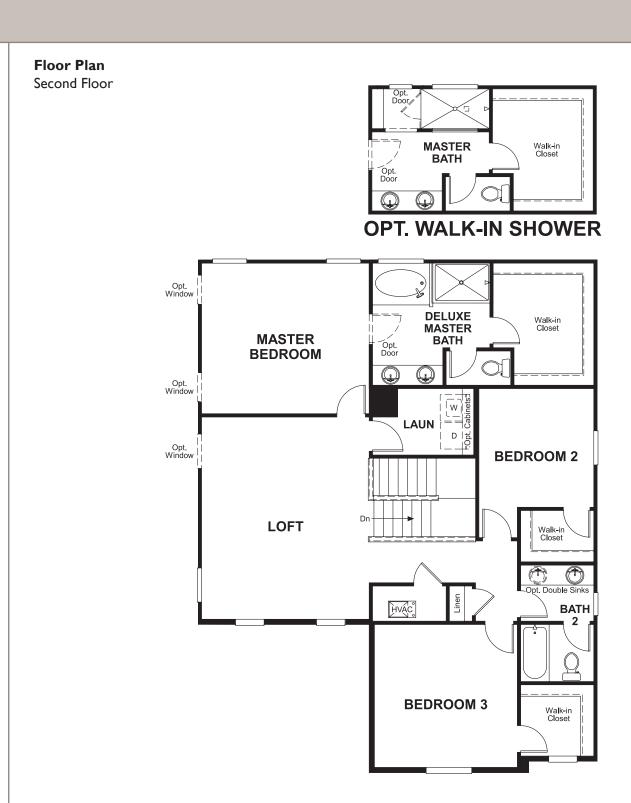
How does this floor plan rate?

Take a look: 100 = Standard new home<sup>+</sup> 130 = Typical resale home<sup>++</sup> The lower the number, the better! Refer to the RESNET® HERS index brochure or go to www.RESNET.us for details.

\*This information is presented for education purposes only. The HERS index for a confirmed rating will be determined by a third-party HERS rater based on data gathered from on-site observations and, if required, testing of rated features for a home as featured, optioned, located, oriented and/or built.

+Standard new home is based on the RESNET® Reference Home definition with a HERS® index of 100 (based on the 2006 International Energy Conservation Code).

++Typical resale home is based on the U.S. Department of Energy definition with a HERS® index of 130.



What's a HERS® Index? HERS stands for Home Energy Rating System, a system created by RESNET® to measure home energy efficiency.^ A Projected HERS index or rating is a computer simulation performed prior to construction by a third-party HERS rater using RESNET-accredited rating software, rated feature and specification data derived from home plans, features and specifications, and other data selected or assumed by the rater. The projected HERS index is approximate and is subject to change without notice. Actual results will vary.

<sup>^</sup>RESNET® has developed the HERS® index to indicate the comparative efficiencies of homes. It is no guarantee that energy efficiencies will be achieved.